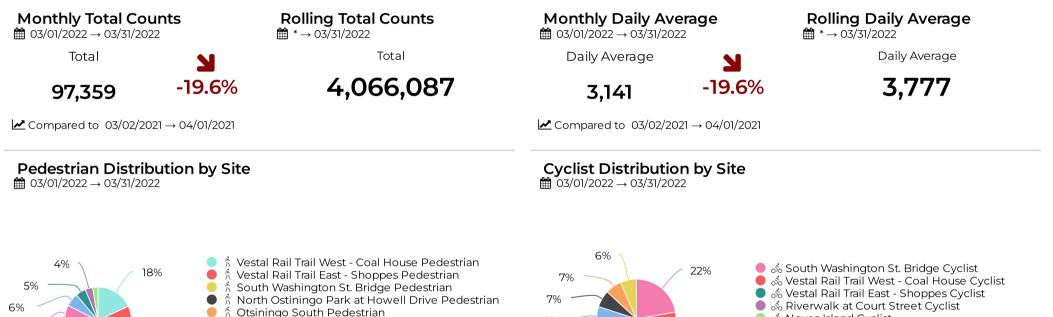
March 2022 Two Rivers Greenway Bike/Ped Report





March 1, 2022 \rightarrow March 31, 2022



- Riverwalk at Court Street Pedestrian
- Confluence Tunnel Pedestrian
- Vestal Rail Trail West Extension Pedestrian
- 🕆 Owego Riverwalk
- 🖄 Noves Island Pedestrian

18%

18%

8% 15% 9%

14%

12%



Son Vestal Rail Trail - West Extension Cyclist

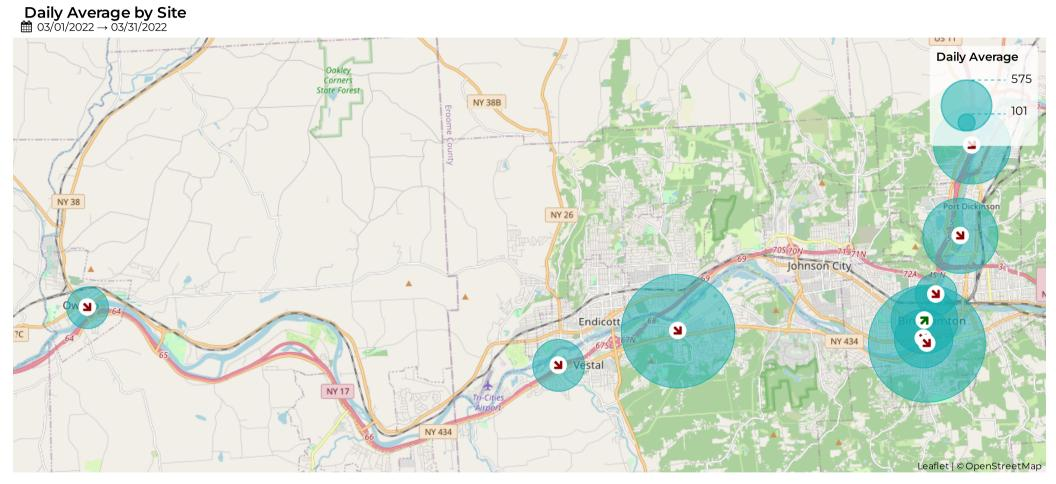


8%

10%

11%

March 1, 2022 \rightarrow March 31, 2022





March 1, 2022 \rightarrow March 31, 2022

Site	Total		Daily Average		Peak Day		Peak Count	
South Washington St. Bridge Cyclist	2,323	✓ -13.1%	75	✓ -13.1%	Fri Mar 18, 2022	Thu Mar 25, 2021	164	✓ -13.7%
Vestal Rail Trail West - Coal House Cyclist	1,525	✓ -33.8%	49	✓ -33.8%	Sun Mar 6, 2022	Sun Mar 21, 2021	197	▲ 0.5%
Vestal Rail Trail East - Shoppes Cyclist	1,435	∨ -16.6%	46	∨ -16.6%	Sun Mar 6, 2022	Wed Mar 10, 2021	182	∨ 0.0%
Riverwalk at Court Street Cyclist	1,241	∨ -34.5%	40	∨ -34.5%	Fri Mar 18, 2022	Sun Mar 21, 2021	104	∨ -45.0%
Noyes Island Cyclist	988	✓ -33.0%	32	✓ -33.0%	Sun Mar 13, 2022	Tue Mar 23, 2021	115	✓ -2.5%
Confluence Tunnel Cyclist	818	∨ -38.2%	26	∨ -38.2%	Fri Mar 18, 2022	Sun Mar 21, 2021	82	✓ -33.3%
North Ostiningo Park at Howell Drive Cyclist	716	∨ -54.6%	23	∨ -54.6%	Fri Mar 18, 2022	Thu Mar 25, 2021	141	✓ -30.2%
Otsiningo South Cyclist	694	∨ -59.0%	22	∨ -59.0%	Fri Mar 18, 2022	Sun Mar 21, 2021	136	✓ -38.5%
Vestal Rail Trail - West Extension Cyclist	673	∨ -29.3%	22	∨ -29.3%	Fri Mar 18, 2022	Sun Mar 21, 2021	125	✓ -12.6%



March 1, 2022 \rightarrow March 31, 2022

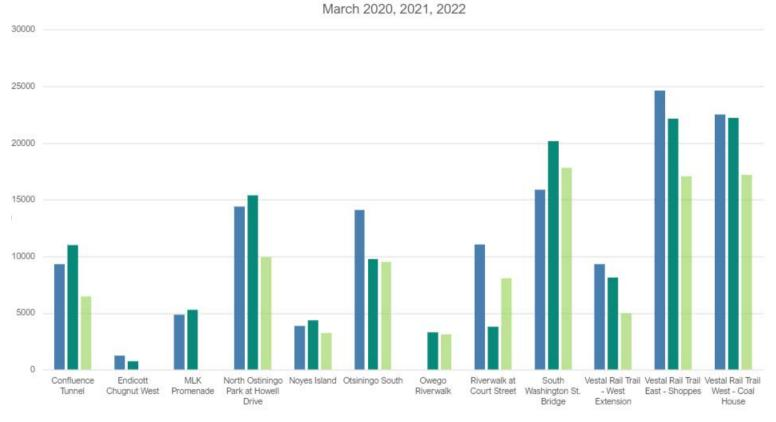
Site	Total		Daily Average		Peak Day		Peak Count	
Vestal Rail Trail West - Coal House Pedestrian	15,647	∨ -20.6%	505	∨ -20.6%	Sun Mar 6, 2022	Wed Mar 10, 2021	1,580	▲ 16.0%
Vestal Rail Trail East - Shoppes Pedestrian	15,637	∨ -22.8%	504	✓ -22.8%	Sun Mar 6, 2022	Sun Mar 21, 2021	1,606	✓ -17.5%
South Washington St. Bridge Pedestrian	15,499	∨ -16.5%	500	✓ -16.5%	Fri Mar 18, 2022	Thu Apr 1, 2021	1,215	✓ -12.8%
North Ostiningo Park at Howell Drive Pedestrian	9,197	✓ -33.0%	297	✓ -33.0%	Sun Mar 6, 2022	Wed Mar 10, 2021	906	∨ -8.9%
Otsiningo South Pedestrian	8,829	▲ 8.0%	285	▲ 8.0%	Sun Mar 6, 2022	Wed Mar 10, 2021	1,177	▲ 67.4%
Riverwalk at Court Street Pedestrian	6,834	▲ 259.3%	220	▲ 259.3%	Sun Mar 6, 2022	Sun Mar 7, 2021	667	▲ 149.8%
Confluence Tunnel Pedestrian	5,627	✓ -41.9%	182	✓ -41.9%	Sun Mar 6, 2022	Wed Mar 10, 2021	624	✓ -10.7%
Vestal Rail Trail - West Extension Pedestrian	4,280	∨ -40.6%	138	∨ -40.6%	Sun Mar 6, 2022	Sun Mar 21, 2021	634	▲ 4.1%
Owego Riverwalk	3,143	✓ -5.1%	101	✓ -5.1%	Sun Mar 6, 2022	Sat Mar 20, 2021	323	▲ 12.2%
Noyes Island Pedestrian	2,253	✓ -23.1%	73	✓ -23.1%	Fri Mar 18, 2022	Wed Mar 10, 2021	204	▲ 15.9%



March 1, 2022 \rightarrow March 31, 2022

Site	Total		Daily Average		Peak Day		Peak Count	
South Washington St. Bridge	17,822	✓ -16.1%	575	✓ -16.1%	Fri Mar 18, 2022	Thu Apr 1, 2021	1,379	∨ -4.9%
Vestal Rail Trail West - Coal House	17,172	✓ -22.0%	554	✓ -22.0%	Sun Mar 6, 2022	Wed Mar 10, 2021	1,777	▲ 14.1%
Vestal Rail Trail East - Shoppes	17,072	✓ -22.3%	551	✓ -22.3%	Sun Mar 6, 2022	Sun Mar 21, 2021	1,788	∨ -16.0%
North Ostiningo Park at Howell Drive	9,913	∨ -35.2%	320	✓ -35.2%	Sun Mar 6, 2022	Sun Mar 21, 2021	1,024	∨ -10.8%
Otsiningo South	9,523	∨ -3.5%	307	✓ -3.5%	Sun Mar 6, 2022	Sun Mar 21, 2021	1,277	▲ 55.7%
Riverwalk at Court Street	8,075	▲ 112.7%	260	▲ 112.7%	Sun Mar 6, 2022	Sun Mar 7, 2021	768	▲ 156.9%
Confluence Tunnel	6,445	✓ -41.4%	208	✓ -41.4%	Sun Mar 6, 2022	Sun Mar 21, 2021	686	✓ -12.2%
Vestal Rail Trail - West Extension	4,953	✓ -39.3%	160	✓ -39.3%	Sun Mar 6, 2022	Sun Mar 21, 2021	726	∨ -3.5%
Noyes Island	3,241	∨ -26.4%	105	∨ -26.4%	Fri Mar 18, 2022	Sun Mar 21, 2021	257	∨ -6.2%
Owego Riverwalk	3,143	∨ -5.1%	101	✓ -5.1%	Sun Mar 6, 2022	Sat Mar 20, 2021	323	▲ 12.2%





2020 2021 2022

