

# BMTS June 2021 Bike/Ped Report



June 1, 2021  $\rightarrow$  June 30, 2021

#### **Monthly Total Counts**

**m** 06/01/2021 → 06/30/2021

Total

**1** -4.4%

153,727

 $\sim$  Compared to  $05/01/2021 \rightarrow 05/31/2021$ 

#### **Rolling Total Counts**

Invalid date → 07/01/2021 12:00 AM

Total

3,162,273

#### Monthly Daily Average

 $\implies$  06/01/2021  $\rightarrow$  06/30/2021

Daily Average

**1.2%** 

5,124

 $\sim$  Compared to 05/01/2021  $\rightarrow$  05/31/2021

#### **Rolling Daily Average**

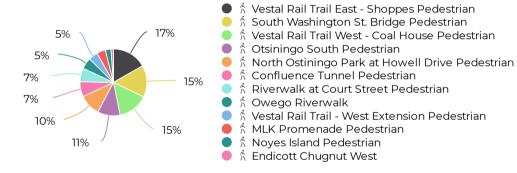
Invalid date → 07/01/2021 12:00 AM

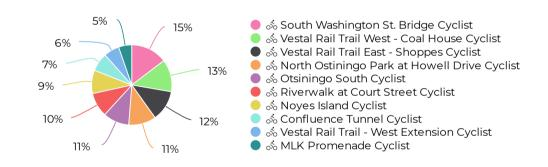
Daily Average

4,256

#### **Pedestrian Distribution by Site**

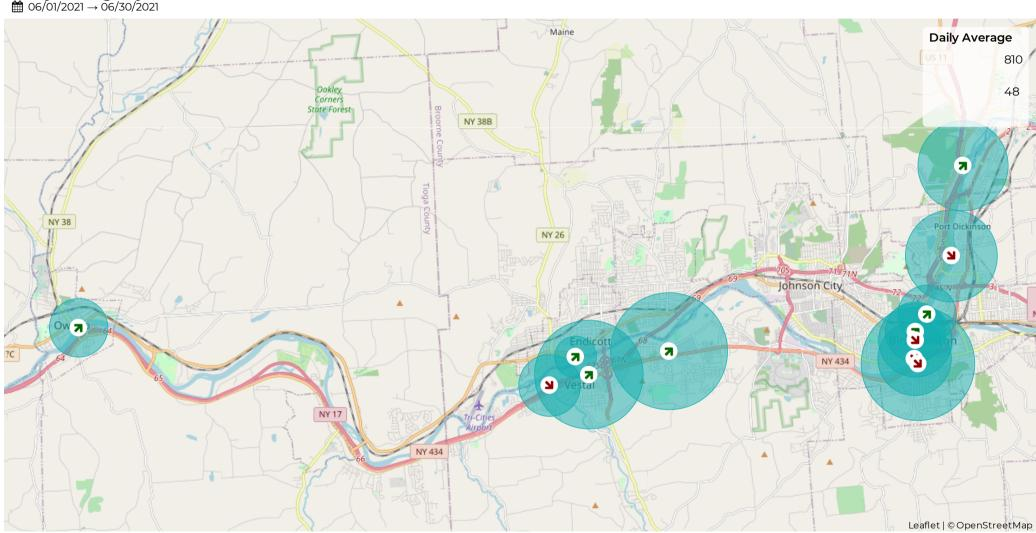
 $\implies$  06/01/2021  $\rightarrow$  06/30/2021





June 1, 2021 → June 30, 2021

# 





June 1, 2021 → June 30, 2021

## 

Site	Total		Average		Peak Count		Peak Period	
South Washington St. Bridge Cyclist	4,969	<b>^</b> 23.9%	166	<b>^</b> 28.0%	228	<b>^</b> 21.3%	Sun Jun 27, 2021	Mon May 17, 2021
Vestal Rail Trail West - Coal House Cyclist	4,423	<b>^</b> 14.7%	147	<b>^</b> 18.5%	266	<b>▲</b> 24.9%	Sat Jun 12, 2021	Mon May 31, 2021
Vestal Rail Trail East - Shoppes Cyclist	4,211	<b>^</b> 14.9%	140	<b>^</b> 18.7%	267	<b>▲</b> 30.2%	Sat Jun 12, 2021	Wed May 19, 2021
North Ostiningo Park at Howell Drive Cyclist	3,755	<b>^</b> 20.3%	125	<b>^</b> 24.3%	200	<b>∨</b> -18.0%	Tue Jun 1, 2021	Mon May 31, 2021
Otsiningo South Cyclist	3,570	<b>^</b> 16.3%	119	<b>^</b> 20.2%	196	<b>∨</b> -20.0%	Sun Jun 20, 2021	Mon May 31, 2021
Riverwalk at Court Street Cyclist	3,319	<b>^</b> 6.4%	ווו	<b>^</b> 10.0%	170	<b>▲</b> 9.7%	Sun Jun 27, 2021	Mon May 17, 2021
Noyes Island Cyclist	3,192	<b>4</b> 5.2%	106	<b>^</b> 50.1%	284	<b>▲</b> 163.0%	Sun Jun 20, 2021	Sat May 22, 2021
Confluence Tunnel Cyclist	2,521	<b>^</b> 16.5%	84	<b>^</b> 20.4%	124	<b>▲</b> 6.9%	Wed Jun 23, 2021	Wed May 19, 2021
Vestal Rail Trail - West Extension Cyclist	2,119	<b>^</b> 11.5%	71	<b>^</b> 15.2%	125	<b>∨</b> -23.8%	Sat Jun 12, 2021	Sat May 15, 2021
MLK Promenade Cyclist	1,798	<b>▲</b> 38.3%	60	<b>~</b> 42.9%	87	<b>^</b> 20.8%	Fri Jun 25, 2021	Mon May 17, 2021

✓ Compared to  $05/01/2021 \rightarrow 05/31/2021$ 



June 1, 2021 → June 30, 2021

Site	Total		Average		Peak Count		Peak Period	
Vestal Rail Trail East - Shoppes Pedestrian	20,089	<b>∨</b> -0.7%	670	<b>^</b> 2.6%	940	<b>∨</b> -4.6%	Wed Jun 23, 2021	Mon May 17, 2021
South Washington St. Bridge Pedestrian	18,410	<b>∨</b> -8.9%	614	<b>∨</b> -5.9%	936	<b>∨</b> -11.9%	Fri Jun 18, 2021	Sat May 15, 2021
Vestal Rail Trail West - Coal House Pedestrian	17,585	<b>∨</b> -3.8%	586	<b>∨</b> -0.6%	855	<b>∨</b> -1.4%	Wed Jun 23, 2021	Mon May 17, 2021
Otsiningo South Pedestrian	13,105	<b>∨</b> -8.8%	437	<b>∨</b> -5.8%	646	<b>∨</b> -30.9%	Wed Jun 16, 2021	Wed May 19, 2021
North Ostiningo Park at Howell Drive Pedestrian	12,344	<b>∨</b> -4.7%	411	<b>∨</b> -1.5%	646	<b>~</b> 4.9%	Wed Jun 16, 2021	Mon May 31, 2021
Confluence Tunnel Pedestrian	8,749	<b>∨</b> -26.1%	292	<b>∨</b> -23.6%	430	<b>∨</b> -29.2%	Sat Jun 5, 2021	Tue May 18, 2021
Riverwalk at Court Street Pedestrian	7,953	<b>∨</b> -35.3%	265	<b>∨</b> -33.1%	397	<b>∨</b> -43.4%	Wed Jun 16, 2021	Mon May 17, 2021
Owego Riverwalk	6,476	<b>▲</b> 12.2%	216	<b>^</b> 16.0%	416	<b>∨</b> -18.7%	Fri Jun 4, 2021	Mon May 31, 2021
Vestal Rail Trail - West Extension Pedestrian	5,409	<b>∨</b> -14.2%	180	<b>∨</b> -11.4%	277	<b>∨</b> -24.3%	Wed Jun 16, 2021	Mon May 31, 2021
MLK Promenade Pedestrian	5,053	<b>∨</b> -9.6%	168	<b>∨</b> -6.6%	251	<b>∨</b> -1.6%	Thu Jun 24, 2021	Thu May 27, 2021
Noves Island Pedestrian Compared to 05/01/2021 → 05/31/2021	3,250	<b>^</b> 1.5%	108	<b>4</b> .9%	153	<b>∨</b> -3.8%	Wed Jun 16, 2021	Wed May 19, 2021



### Monthly Counts Comparison

June 1, 2021 → June 30, 2021

